ENVIRONMENTAL RESEARCH

LETTERS

LETTER • OPEN ACCESS

The future distribution of wetland birds breeding in Europe validated against observed changes in distribution

To cite this article: Alaaeldin Soultan et al 2022 Environ. Res. Lett. 17 024025

View the article online for updates and enhancements.

You may also like

- The amplification and analysis of cytochrome oxidase 1 (CO1) Gene of Ornithoptera croesus from Bacan Island Abdu Mas'ud, C Roini, B.K. Lahati et al.
- The conservation of ecosystem and biological diversity in Alakol Biosphere Reserve (East Kazakhstan) R Jashenko, E Maltseva and V Ilina
- Design optimization of a twist compliant mechanism with nonlinear stiffness
 Y Tummala, M I Frecker, A A Wissa et al.

ENVIRONMENTAL RESEARCH

LETTERS



OPEN ACCESS

RECEIVED

26 September 2021

REVISED

12 January 2022

ACCEPTED FOR PUBLICATION

25 January 2022

10 February 2022

Original content from this work may be used under the terms of the Creative Commons Attribution 4.0 licence.

Any further distribution of this work must maintain attribution to the author(s) and the title of the work, journal citation and DOI.



LETTER

The future distribution of wetland birds breeding in Europe validated against observed changes in distribution

Alaaeldin Soultan¹, Diego Pavón-Jordán², Ute Bradter², Brett K Sandercock², Wesley M Hochachka³, Alison Johnston³,⁴, Jon Brommer⁵, Elie Gaget⁵,⁶ ⑩, Verena Keller⁻ጾ, Peter Knaus® ⑩, Karen Aghababyan⁹, Qenan Maxhuni¹⁰, Alexandre Vintchevski¹¹, Károly Nagy¹², Liutauras Raudonikis¹³, Dawn Balmer¹⁴, David Noble¹⁴, Domingos Leitão¹⁵, Ingar Jostein Øien¹⁶, Paul Shimmings¹⁷, Elchin Sultanov¹⁸, Brian Caffrey¹⁹, Kerem Boyla²⁰, Dimitrije Radišić²¹, Åke Lindström²², Metodija Velevski²³, Clara Pladevall²⁴, Lluís Brotons^{25,26,27}, Šť astný Karel²⁸, Draženko Z Rajković²⁹, Tomasz Chodkiewicz^{30,31}, Tomasz Wilk³², Tibor Szép³³, Chris van Turnhout^{34,35}, Ruud Foppen^{34,35}, Ian Burfield³⁶, Thomas Vikstrøm^{37,38}, Vlatka Dumbović Mazal³⁹, Mark Eaton^{40,41}, Petr Vorisek⁴², Aleksi Lehikoinen⁴³, Sergi Herrando^{7,25,44}, Tatiana Kuzmenko⁴⁵, Hans-Günther Bauer⁴⁶, Mikhail V Kalyakin⁴⁷, Olga V Voltzit⁴⁷, Jovica Sjeničić⁴⁸ and Tomas Pärt¹

- Department of Ecology, Swedish University of Agricultural Sciences, Uppsala, Sweden
- Department of Terrestrial Ecology, Norwegian Institute for Nature Research (NINA), P.O. Box 5685 Torgarden, N-7485 Trondheim, Norway
- Cornell Laboratory of Ornithology, Cornell University, Ithaca, NY 14850, United States of America
- Conservation Science Group, Department of Zoology, University of Cambridge, CB2 3QZ Cambridge, United Kingdom
- Department of Biology, University of Turku, 20500 Turku, Finland
- International Institute for Applied Systems Analysis (IIASA), Laxenburg, Austria
- European Bird Census Council, Nijmegen, The Netherlands
- Swiss Ornithological Institute, Sempach, Switzerland
- BirdLinks Armenia NGO, 87b Dimitrov, apt 14, Yerevan 0020, Armenia
- $^{10}\,$ Kosovo Institute for Nature Protection, Str. L. Haradinaj, ex-Rilindja, 10000 Prishtine, Kosovo
- 11 CEO, APB-BirdLife Belarus, Minsk, Belarus
- $^{12}\,\,$ MME BirdLife Hungary, PO. Box 16, H-4402 Nyiregyháza, Hungary
- $^{13}\;$ Bird Life Lithuania, Naugarduko g. 47-3, LT-03208 Vilnius, Lietuva
- British Trust for Ornithology, The Nunnery, Thetford, IP24 2LD Norfolk, United Kingdom
- $^{15}\;$ SPEA—Portuguese Society for the Study of Birds, Lisboa, Portugal
- ¹⁶ NOF-BirdLife Norway, Sandgata 30 B, NO-7012 Trondheim, Norway
- Norsk Ornitologisk Forening/BirdLife Norway, Sandgata 16 B, NO 7012 Trondheim, Norway
- $^{18}\,$ Azerbaijan Ornithological Society, Baku, Azerbaijan Republic
- $^{\rm 19}~$ BirdWatch Ireland, Wicklow, Ireland
- ²⁰ eBird National Editor, Istanbul, Turkey
- 21 Department of Biology and Ecology, Faculty of Sciences, University of Novi Sad, Novi Sad, Serbia
- Department of Biology, Biodiversity unit, Lund University, S-223 62 Lund, Sweden
- Macedonian Ecological Society, Skopje, North Macedonia
- Andorra Research and Innovation, Sant Julià de Lòria, Andorra
- ²⁵ Forest Science Centre of Catalonia (CTFC), 25280 Solsona, Spain
- $^{26}\,$ CREAF, 08193 Cerdanyola del Vallès, Spain
- ²⁷ CSIC, 08193 Cerdanyola del Vallès, Spain
- ²⁸ Faculty of Environmental Sciences, Czech University of Life Sciences, Prague, Czech Republic
- ²⁹ Center for Biodiversity Research, 21000 Novi Sad, Serbia
- 30 Museum & Institute of Zoology, Polish Academy of Sciences, Wilcza 64, 00-679 Warszawa, Poland
- $^{31}\,$ Polish Society for the Protection of Birds (OTOP), ul. Odrowaza 24, 05-270 Marki, Poland
- ³² Polish Society for the Protection of Birds (OTOP), Kraków, Poland
- ³³ Institute of Environmental Sciences, University of Nyíregyháza, Nyíregyháza, Hungary
- ³⁴ Sovon Dutch Centre for Field Ornithology, Nijmegen, The Netherlands
- 35 Department of Animal Ecology & Ecophysiology, Institute for Water and Wetland Research, Radboud University, Nijmegen, The Netherlands
- $^{36}\;$ Bird Life International, Cambridge, United Kingdom
- $^{\rm 37}~$ Dansk Ornitologisk Forening, Copenhagen, Denmark
- ³⁸ BirdLife, Copenhagen, Denmark
- ³⁹ Institute for Environment and Nature, Zagreb, Croatia
- 40 Centre for Conservation Science, The Royal Society for the Protection of Birds, Newcastle, United Kingdom
- 41 European Bird Census Council, Newcastle, United Kingdom
- ⁴² Czech Society for Ornithology, Prague, Czech Republic

- ⁴³ The Helsinki Lab of Ornithology, Finnish Museum of Natural History, P.O. Box 17, Helsinki, Finland
- 44 Catalan Ornithological Institute, Natural History Museum of Barcelona, Pl. Leonardo da Vinci 4-5, 08019 Barcelona, Catalonia, Spain
- 45 Ukrainian Society for the Protection of Birds, Kiev, Ukraine
- 46 Max Planck Institute of Animal Behavior, 78315 Radolfzell, Germany
- ⁴⁷ Zoological museum of the Lomonosov Moscow State University, Bolshaya Nikitskaya Str., 2, Moscow 125009, Russia
- ⁴⁸ Society for Research and Protection of Biodiversity, Banja Luka, Bosnia and Herzegovina

E-mail: alaaeldin.soultan@slu.se

Keywords: European Breeding Bird Atlas, breeding distributions, climate change, land-use change, species distribution models Supplementary material for this article is available online

Abstract

Wetland bird species have been declining in population size worldwide as climate warming and land-use change affect their suitable habitats. We used species distribution models (SDMs) to predict changes in range dynamics for 64 non-passerine wetland birds breeding in Europe, including range size, position of centroid, and margins. We fitted the SDMs with data collected for the first European Breeding Bird Atlas and climate and land-use data to predict distributional changes over a century (the 1970s–2070s). The predicted annual changes were then compared to observed annual changes in range size and range centroid over a time period of 30 years using data from the second European Breeding Bird Atlas. Our models successfully predicted ca. 75% of the 64 bird species to contract their breeding range in the future, while the remaining species (mostly southerly breeding species) were predicted to expand their breeding ranges northward. The northern margins of southerly species and southern margins of northerly species, both, predicted to shift northward. Predicted changes in range size and shifts in range centroids were broadly positively associated with the observed changes, although some species deviated markedly from the predictions. The predicted average shift in core distributions was ca. 5 km yr^{-1} towards the north (5% northeast, 45% north, and 40% northwest), compared to a slower observed average shift of ca. $3.9 \, \mathrm{km \ yr^{-1}}$. Predicted changes in range centroids were generally larger than observed changes, which suggests that bird distribution changes may lag behind environmental changes leading to 'climate debt'. We suggest that predictions of SDMs should be viewed as qualitative rather than quantitative outcomes, indicating that care should be taken concerning single species. Still, our results highlight the urgent need for management actions such as wetland creation and restoration to improve wetland birds' resilience to the expected environmental changes in the future.

1. Introduction

Considerable effort has been invested in conserving biodiversity over recent decades. Yet, biodiversity losses continue at an unprecedented rate, as reflected by ongoing declines in population size and range contractions for many species worldwide (Pievani 2014, Tittensor et al 2014). The observed changes in the distribution of many species during recent decades have been primarily attributed to the ongoing rapid climate change, and to large-scale habitat loss (Brommer et al 2012, Reif and Flousek 2012, Gillings et al 2015, Hovick et al 2016, Pavón-Jordán et al 2019). Historical data clearly show that species may respond to climate and habitat changes by adjusting their spatial distributions (Parmesan et al 1999, Thomas and Lennon 1999, Brommer et al 2012, Littlefield et al 2017, Pavón-Jordán et al 2019). Therefore, it is recommended to consider climate as well as land-use

variables to better describe drivers of species distribution changes (Newbold 2018).

Bird species that are ecologically dependent on wetlands are commonly used as indicators of wetland ecosystem health (Williamson *et al* 2013) and provide valuable ecosystem services such as food supply, pest control, seed dispersal, and cultural services such as recreation and hunting (Hamilton *et al* 1994, Teo 2001, Green and Elmberg 2014, Lehikoinen *et al* 2017). Still, many species of wetland birds have been declining worldwide and a subset has been classified as threatened species during the 20th century (Wang *et al* 2018, BirdLife International 2021).

The expected changes in environmental conditions due to increases in global temperatures and changes in the land-use patterns that are likely to affect species distributions in the 21st century (IPCC 2014). Determining the expected change in range dynamics such as the direction and the magnitude

of change in range margins and centroid allows for evaluating current networks and boundaries of protected areas with the possibility of moving from static to dynamic designs where the boundaries of protected areas change over time (Rayfield et al 2008, Cashion et al 2020). The range centroid is the centre of gravity of a distribution polygon and represents the core distribution of a species, where the abiotic conditions are assumed to be optimal for the species' biological and ecological functions (Sales et al 2020). Range dynamics may differ between the centroid and the margins but relatively few studies have considered the multiple changes in range characteristics (i.e. changes in range size, centroid, and margins). Huntley et al (2007) used a climatic-surface model on European birds to predict overall changes in range characteristics considering climate scenarios only and did not incorporate land-use scenarios. However, studies have shown that incorporating land-use information with climate information can significantly improve the predictive ability of species distribution models (SDMs) (Lee and Jetz 2011, Sohl 2014).

Despite the surge in use of SDMs to predict future distributions during the last two decades (Newbold 2018, Soultan *et al* 2019), few studies have been able to use independent data to evaluate the predictive accuracy and temporal transferability of SDMs (Areias Guerreiro *et al* 2016, Barbet-Massin *et al* 2018). Nevertheless, the few studies available have reported interesting differences between the observed and predicted changes in species ranges, which provide new insights that will help to improve SDM methods (Virkkala and Lehikoinen 2014, Brun *et al* 2016).

Here, we investigate the potential impacts of projected climate and land-use changes on the breeding distributions of 64 non-passerine wetland bird species in Europe, based on distribution data collected for the first European Breeding Bird Atlas (EBBA1, Hagemeijer and Blair 1997). We advance upon previous analyses for wetland birds in Europe (Huntley *et al* 2007, 2008) by (a) incorporating landuse change scenarios together with climate change scenarios, (b) using ensemble SDMs, and (c) comparing predicted changes from the SDMs to the actual observed changes from the second European Breeding Bird Atlas (EBBA2, Keller *et al* 2020).

2. Methods

Species occurrences for 64 non-passerine wetland bird species that breed in Europe were obtained from the first Atlas of European Breeding Birds (Hagemeijer and Blair 1997), hereafter 'EBBA1', which was compiled and published by the European Bird Census Council (EBCC). Appendix S1: Species data and study area (available online at stacks.iop.org/ERL/17/024025/mmedia).

Four climatic variables from the CHELSA database, known to have high ecological relevance for bird distribution, were considered in the SDMs (Karger et al 2017, Karger and Zimmermann 2018): (a) mean seasonal temperature during April–July (Araújo et al 2009), (b) total seasonal precipitation during April–July (Barbet-Massin et al 2012), (c) seasonal growing degree-days >5 °C (Barbet-Massin et al 2012, Newbold 2018), and (d) the seasonal water balance (Skov and Svenning 2004, Newbold 2018). Appendix S2: Environmental variables.

Four land-use variables were considered in the SDMs: (a) 'wetland habitat' (Lehner and Döll 2004), (b) 'pasture' henceforth referred to as the 'agricultural land', (c) 'forest land', and (d) 'urban land' as defined by Hurtt *et al* (2019, 2020). Land-use variables were compiled for 1984 which was the mid-year of the 24 year period for EBBA1 (1972–1995, appendix S2: Environmental variables).

For future projections, we obtained climatic variables for the future period 2061–2080 (henceforth referred to as the '2070') based on five global climate models (GCMs), bcc-csm1-1, CCSM4, GISS-E2-R, HadGEM2-AO, and MRI-CGCM3, under four representative concentration pathways (RCP2.6, RCP4.5, RCP6, and RCP8.5) from CHELSA (Karger *et al* 2017, Karger and Zimmermann 2018). The land-use scenarios for the future period 2070 were obtained from land-use harmonization (Hurtt *et al* 2020). The four RCPs represent different socioeconomic models, ranging from low (RCP2.6) to high (RCP8.5) scenarios of greenhouse gas emissions (Polaina *et al* 2021). Appendix S3: Future environmental variables.

We modelled the breeding ranges of wetland birds by fitting ensemble SDMs using four commonly used presence-absence SDM algorithms (GLM, GAM, GBM, and RF) with default settings available within the 'biomod2' R package (R Core Team 2016, Thuiller et al 2016). SDM predictive performance was evaluated using the area under the curve (AUC; a threshold-independent metric) (Fielding and Bell 1997) and the true skill statistic (TSS; a threshold-dependent metric) (Allouche et al 2006). Appendix S4: Model performance.

The modelled breeding ranges during the reference period 1972-1995 for EBBA1 were projected into the future (2070) under four RCPs and five GCMs. To minimize the prediction uncertainty due to the large variability among the GCMs, we used the median of five GCMs (Goberville et al 2015, Cianfrani et al 2018, Soultan et al 2019). Extrapolation Detection tool (ExDet) (Mesgaran et al 2014) was used to assess the presence of non-analogue environmental conditions and to determine the degree of extrapolation (appendix S5: non-analogue environments and extrapolation). Last, the reference and future distribution ranges were classified into suitable and unsuitable ranges using a threshold that maximizes both model sensitivity and specificity (Liu et al 2013).

Three metrics were used to quantify the impact of environmental changes on the dynamics of breeding ranges for wetland birds: (a) per cent change in the area of the breeding range, (b) directionality and displacement shifts for the range centroid, and (c) latitudinal shifts of the northern and southern margins of the range (km yr⁻¹). Changes in breeding range size were measured by calculating the range expansion (number of gained pixels; G) and range contraction (number of lost pixels; L), and relating them to the size of the reference range (total number of pixels; N) using 'BIOMOD_RangeSize' function in the 'biomod2' R package (Thuiller et al 2016). Directionality and displacement shifts of the geographic range centroid were quantified by delineating standard deviational ellipse (SDE) (Furfey 1927, Johnson and Wilson 2009) over the reference and future ranges of a given species. As such, the centroid of SDE was used to represent species ranges' centroid. We quantified the directionality and displacement shifts in the range centroid by calculating the direction as a bearing relative to true north (0°) and the linear distances respectively, between the centroids of the reference and future ranges. SDE was calculated using 'calc_sde' function implemented in 'aspace' R package (Bui et al 2012), while both bearing and linear distance were calculated using 'bearing' and 'distGeo' functions, respectively, implemented in 'geosphere' R package (Hijmans 2019). It is expected that in case of expanding range size, the ranges of southerly species breeding in southern Europe might move northward, whereas the range of northerly species breeding in northern Europe might expand southward. Similarly, in the case of contracting range size, the ranges of southerly species would retract southward, whereas the ranges of northerly species would retract northward (Thomas and Lennon 1999, Kujala et al 2013). Therefore, based on the centroids of breeding ranges (i.e. the centroid of SDE), we classified our species into either northerly or southerly species if the breeding range's centroid was above or below the mean latitude of the study area of 5500 000 m (Thomas and Lennon 1999, Zuckerberg et al 2009).

For the latitudinal shifts of southerly species, we measured the linear distance between the northern margin at the reference period and the predicted future periods for a given species (Ordonez and Williams 2013, Carroll *et al* 2015). The northern margin was defined as the mean value of the upper 90% latitudes (90th percentile) of the pixels that were predicted suitable. For northerly species, we measured the linear distance between the southern margin at the reference period and the predicted future periods for a given species (Ordonez and Williams 2013, Carroll *et al* 2015). The southern margin was defined as the mean value of the lower 10% latitudes (10th percentile) of the pixels that were predicted suitable.

Shifts in the latitudinal range margins are sensitive to original range size because small ranges can have larger potential shift (Williams and Blois 2018), and to natural barriers within the species' biogeographic regions such as Arctic ocean for northerly species. Therefore, to test whether a relationship exists between the predicted shifts in a range's latitudinal margins and the predicted changes in range size, we applied the approach developed by Thomas and Lennon (1999). We statistically estimated shifts in the southern margins of the northerly species and northern margins of the southerly species as the intercept of a regression line depicting the linear relationship between shifts in species range latitudinal margins and the changes in range size (Thomas and Lennon 1999, Taheri et al 2016). The change in range size was calculated as *log10* of the proportion of the number of occupied pixels in the future over the number of occupied pixels in the reference range (Brommer et al 2012, Williams and Blois 2018). The regression intercept value, the parameter of interest, gives the average shift in range margins independent from changes in range size, where a positive intercept indicates a northward shift in range margins (Zuckerberg et al 2009, Kujala et al 2013).

2.1. Comparing predicted changes in species range with observed changes

The EBBA2 was recently published by EBCC (Keller et al 2020). EBBA2 is based on nationally collected data on breeding birds' distributions in Europe between 2013 and 2017 at a spatial resolution of 50×50 km grid cell and using the same methodological standards as for EBBA1. Comparisons of bird distributions collected during two time periods that were three decades apart (EBBA1: 1984, EBBA2: 2015) gave us a unique opportunity to evaluate and test predictions of SDMs. Our study objective was to compare the predicted changes in range size and range centroid from EBBA1 data with the observed changes (log10-transformed) calculated from EBBA2 data, assuming a constant rate of changes (linear) over the time.

We measured the displacement shifts of the range centroid by delineating SDE over EBBA1 and EBBA2 data of a given species. We measured the displacement shifts in the range centroid by calculating the linear distances between the centroids of the observed SDE of EBBA1 and SDE of EBBA2 data. The shifts in range centroids and changes in range sizes were calculated over different time scales, \sim 30 years for the observed and \sim 85 years for the predicted. Estimated shifts in range centroids were scaled to average annual shifts by dividing the observed and the predicted shifts in range centroids by the number of years, i.e. 30 and 85 respectively. We ran a linear regression to quantify the relation between the observed and predicted average annual shifts in range centroids. In the same way, we compared the predicted changes in range size with the

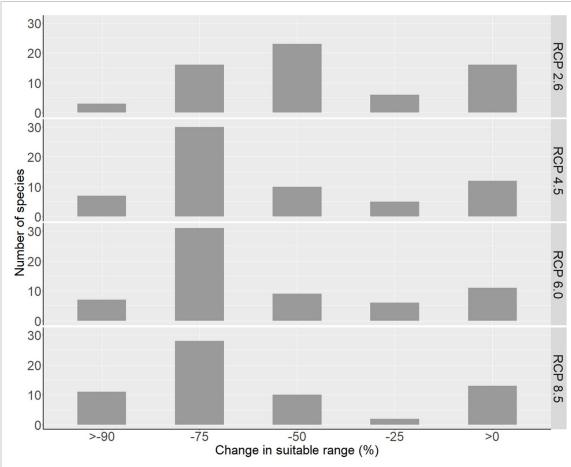


Figure 1. The predicted change in the size of the breeding ranges under four different RCPs (2.6, 4.5, 6.0, and 8.5) in the future period (2070) compared to 1985. Alternative scenarios represent optimistic (RCP2.6) to pessimistic scenarios for emissions (RCP8.5).

observed changes. The observed changes in range size were calculated using 'BIOMOD_RangeSize' function in the biomod2' R package (Thuiller *et al* 2016).

3. Results

We used occurrence data for 64 non-passerine wetland birds breeding in Europe with taxa representing 14 families (table S1). The most species-rich families included Anatidae (24 species) and Scolopacidae (nine species). All ensemble SDMs showed good predictive performance (TSS mean = 0.72, SD = 0.11, and AUC mean = 0.92, SD = 0.04; table S1).

3.1. Changes in breeding range size

Our ensemble models predicted significant changes in the breeding ranges for most wetland birds under the projected future environmental conditions in Europe. Almost 75% of the species were predicted to contract their ranges, whereas ca. 20% of the species were predicted to expand their ranges (figures 1, 2 and table S2). The extent of the change in species range varied among species and according to the four different RCPs. For instance, ca. 25% and ca. 20% of the species were predicted to expand their breeding ranges by 2070 according to RCP 2.6 and 8.5,

respectively. Four species with south-central distributions, little egret (*Egretta garzetta*), great white egret (*Ardea alba*), red-crested pochard (*Netta rufina*), and Kentish plover (*Charadrius alexandrinus*), were predicted to markedly expand their breeding ranges in the future (table S2). Other species such as common moorhen (*Gallinula chloropus*) and little grebe (*Tachybaptus ruficollis*) were predicted to maintain their reference breeding range in the future.

Range contractions were predicted for several northerly species, whereas almost all species that were predicted to expand their breeding range were southerly species (table S2). The pattern of change in range size was fairly consistent among the RCPs, with only a few species showing an inconsistent pattern of change such as black-crowned night heron (*Nycticorax nycticorax*) and red-throated diver (*Gavia stellata*) (table S2).

3.2. Shifts in centroids of breeding ranges

All species were predicted to shift their breeding range centroids, irrespective of the RCPs. A majority of species were predicted to shift their breeding range centroids in a northerly direction (ca. 5% NE, 45% N, and 40% NW) (figure 2 and table S3). The mean displacement shift in range centroid was predicted to

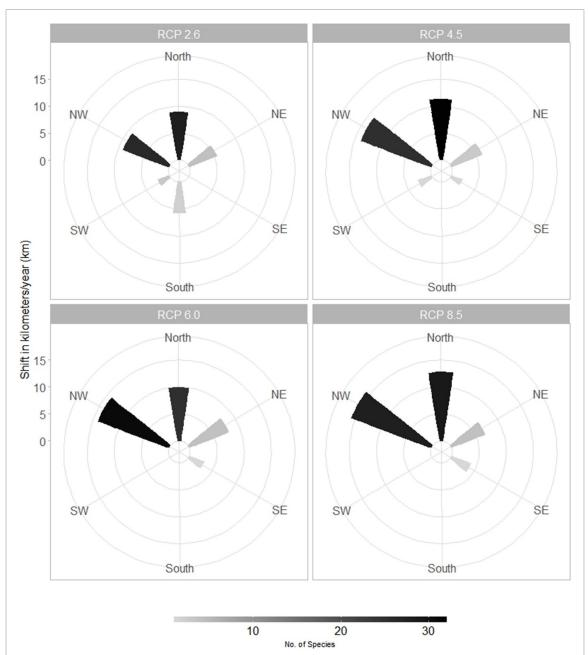


Figure 2. The predicted change in the directions of the centroid of the ranges of breeding birds. The scale bar represents the number of species, and the y-axis is the estimated displacement of the range centroids per year.

be ca. 5 km yr⁻¹ across 64 wetland birds. Appendix S6: Shifts in breeding ranges centroids.

3.3. Shifts in range margins

Both northern and southern range margins were predicted to shift northward. However, the magnitude of margin shifts was dependent on the species. For northerly species, shifts in their southern margins varied among the RCPs, with a mean displacement shift of ca. 2 km yr⁻¹ (figure 3 and table S4). For southerly species, the shifts in their northern margins varied from ca. 0–25 km yr⁻¹ depending on the RCPs with a mean shift of ca. 6 km yr⁻¹ (figure 3 and table 1).

Changes in range size were positively correlated with the predicted annual shifts in northern margins

of southerly species, which suggest an increase in the number of suitable sites at northern boundaries (table 1). Changes in range size were negatively correlated with the predicted annual shifts in southern margins of northerly species, suggesting a decrease in the number of suitable sites at southern margins.

3.4. Comparing the predicted change in species range with the observed change

There was a significant positive association between the observed and the predicted annual changes in breeding range size and also the annual shifts in centroids (figure 4). The predicted contractions of breeding range sizes were in general larger than what was observed in EBBA2 (intercept = -0.29 ± 0.15). However, some species were predicted to contract

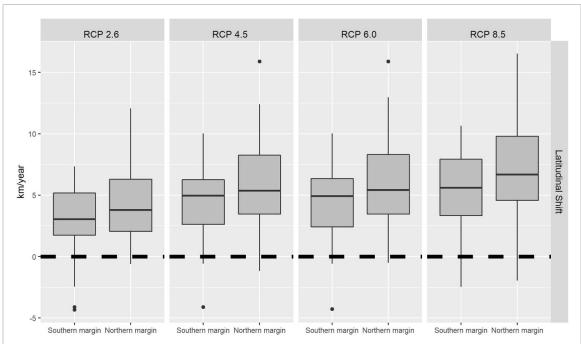


Figure 3. Predicted shifts in the southern and northern margins of breeding ranges of 64 species of wetland birds. Positive values above the dashed line indicate shifts toward the north. The values on the y-axis represent the annual displacement in range margins in km yr⁻¹.

Table 1. The predicted annual (km yr $^{-1}$) latitudinal shifts of southern and northern range margins for 41 northerly and 23 southerly wetland bird species, respectively, as a function of the predicted change in range sizes. The significant positive estimate of latitudinal shift indicates a shift northward, while the negative estimate indicates a shift southward.

RCP	Parameter	Estimate	t	P	Estimate	t	P
2.6	Latitudinal shift	4.97	7.37	0.001	2.04	2.18	0.03
	Range change	350.77	1.61	0.12	-431.03	-1.58	0.12
4.5	Latitudinal shift	6.68	9.61	0.001	2.26	2.36	0.020
	Range change	90.93	0.45	0.65	-569.81	-2.01	0.006
6.0	Latitudinal shift	6.56	9.37	0.001	1.36	1.32	0.19
	Range change	83.18	0.42	0.67	-708.81	3.56	0.001
8.5	Latitudinal shift	8.51	12.97	0.001	0.39	0.36	0.72
	Range change	311.11	1.75	0.09	-881.64	-5.01	0.001
		Northern margin			Southern margin		

their breeding ranges while they showed no change or a small increase in range such as the tufted duck (*Aythya fuligula*), pochard and whooper swan (*Cygnus cygnus*) (figure 4(a) and table S2). The predicted shifts in range centroids were on average greater (ca. 5 km yr $^{-1}$) than the observed ones (ca. 3.9 km yr $^{-1}$) (intercept = 3.06 \pm 0.31; figure 4(b) and table S3). The differences in predicted vs observed shifts were largest for species with small observed shifts in distribution (figure 4(b) and table S3).

4. Discussion

The ensemble SDMs based on the expected changes in climate and land-use in the coming decades predicted significant contractions in the breeding ranges of many wetland birds, while only a few species were predicted to expand their breeding ranges. In general, most species distributions, as estimated by range centroids and range margins, were predicted to move northwards. The predicted shifts in range centroids were positively associated with the observed shifts in centroids over the 30 years (the 1980s–2010s) from EBBA2 data. Similarly, the predicted and observed changes in breeding distribution range size were positively related although some species displayed marked differences between predicted and observed changes.

Our SDMs predicted: (a) considerable reductions in the size of the breeding ranges size (>50%) for many European wetland birds in the coming decades (figure 1 and table S2), (b) an average northward shift in breeding range centroids of ca. 5 km yr⁻¹ (figure 2 and table S3), and (c) corresponding shifts in range margins with average displacement shifts of 2 and 6 km yr⁻¹ for southern range margins of northerly

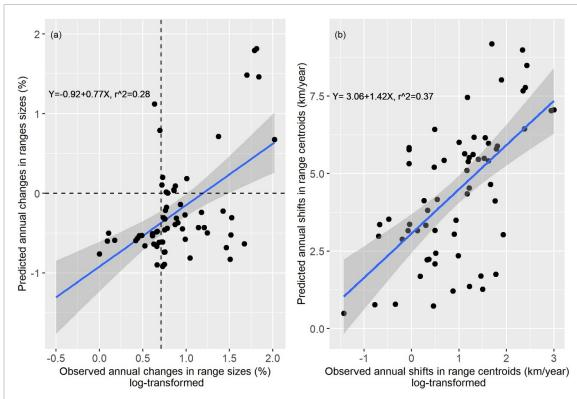


Figure 4. The relationship between the predicted and the observed (log10-transformed) shifts in ranges sizes (a) and the predicted and observed (log10-transformed) changes in ranges centroids (b) of breeding wetland bird species in Europe. The solid blue line and shaded area represent the fitted value and the standard error of the fitted regression model.

species and northern range margins for southerly species, respectively (table 1). Our results are in line with other studies that have reported shifts of breeding distributions and range size (Huntley *et al* 2007, 2008, Barbet-Massin *et al* 2012, Williams and Blois 2018) and their range margins (Thomas and Lennon 1999, Brommer 2004, Hitch and Leberg 2007, Kujala *et al* 2013, Ordonez and Williams 2013, Tayleur *et al* 2015, Huang *et al* 2017). In reality, observed changes in range size and shifts of range centroids appear generally smaller than those that predicted (Thomas and Lennon 1999, Brommer 2004, Hitch and Leberg 2007, Huang *et al* 2017) because species ranges and abundances are responding to climate with a time lag ('climate debt' sensu (Devictor *et al* 2008, 2012)).

In our study, species with wide southerly breeding distribution such as red-crested pochard, great white egret, and little egret were among those that were predicted to expand their breeding ranges in the future (table S2). The pattern of expansion for these species was also supported by the observed expansion reported by EBBA2 (Keller *et al* 2020). Species with broad distributions often encompass several sub-populations each with distinctive ecological characteristics and dynamics (Stockwell and Peterson 2002). Furthermore, such species are characterized by a wider environmental domain than they currently occupy, so they might benefit from new environmental conditions and, therefore, be able to expand their ranges (Stockwell and Peterson 2002, Koschová

et al 2014). A second explanation for expansion of the southerly species could be that their ranges are not constrained by the continental border in the north (Koschová et al 2014).

About 75% of the modelled bird species were predicted to contract their breeding ranges in Europe in the future. For some species, such as longtailed duck (Clangula hyemalis) and common snipe (Gallinago gallinago), our SDMs predicted major contractions by 2070s. The magnitude of the predicted contractions (>50%) were consistent with results for many other birds at local (Andriamasimanana and Cameron 2013), regional (Harrison et al 2003, Virkkala et al 2008), and continental-scale (Barbet-Massin et al 2012, Langham et al 2015). The contractions were partly inconsistent with the observed changes from EBBA2 (Keller et al 2020) as many species including long-tailed duck and common snipe were observed to largely have almost the same range size in 2015 as 30 years earlier (table S2).

Some species also show a marked opposite pattern between predicted and observed range changes such as common merganser (*Mergus merganser*) and smew (*Mergellus albellus*) (figure 4(a)). Large discrepancies may have been a result of some biotic factors not considered in our model. For instance, over the last decades, some species have strongly benefitted from the increased protection and conservation, intensified farming, and milder winters (Keller *et al* 2020, Pavón-Jordán *et al* 2020, Gaget *et al* 2021).

We focused on conditions during the breeding season but milder winters have benefitted the population sizes of several short-distance migrants that are wintering in central-north Europe (Musilová et al 2015, 2018). Positive effects of wetland protection and mild winters could be possible explanations for predicted decreases but observed increases in range sizes for grey heron (Ardea cinerea), common goldeneye (Bucephala clangula), smew, and great cormorant (Phalacrocorax carbo) (table S2). Similarly, the divergence between the predicted expansion and the observed contraction in the breeding range of Kentish plover (table S2) could be attributed to the development in coastal breeding habitats (Montalvo and Figuerola 2006), and changed grazing pressure at coastal grasslands and increased predator populations (Keller et al 2020). Further, we assumed a constant linear rate of changes in breeding ranges over time due to the lack of data that can inform a better realistic assumption. For some species, the environmental predictors might not be able to capture the main niche dimensions of species. Examples are many fish-eating species such as goosander, smew and great cormorant that probably increased in numbers as a result of changed fish communities (Østnes and Kroglund 2015, Frederiksen et al 2018), and large grazing birds such as whooper swan and common crane (Grus grus) that have increased due to changes in agricultural practices (Montràs-Janer et al 2020).

Why are most species predicted to contract their breeding range? First, the majority of the species that were predicted to contract their ranges are breeding in northern Europe, and thus constrained by the northern continental border (Gregory *et al* 2009, Koschová *et al* 2014). Second, the rate of climate change at northern latitudes could be faster as compared to that of the southern latitudes (Jetz *et al* 2007, Koschová *et al* 2014).

The northward shift of the southern margins was mainly driven by losing suitable sites at lower latitudes (significant negative range shift in table 1), while the northward shift of the northern margins was driven by gaining suitable sites at higher latitudes (significant positive range shift in table 1). A similar pattern has been found in several observational studies and has mainly been attributed to the latitudinal temperature changes (Thomas and Lennon 1999, Brommer 2004, Hitch and Leberg 2007, Kujala *et al* 2013, Ordonez and Williams 2013, Huang *et al* 2017).

The predicted average displacement shift of breeding range centroids (5 km yr⁻¹) is consistent with the average shift predicted in previous SDMs' studies (Huntley *et al* 2007, Russell *et al* 2015). Although most other SDMs' studies predicting a shift in range centroids suggest a shift towards the north, observational data from atlas inventories at country scale suggest these shifts to be smaller than predicted (ca. 1 km yr⁻¹) (Hickling *et al* 2006, Brommer *et al* 2012, Virkkala and Lehikoinen 2014,

Gillings et al 2015). The predicted predominant northward (NW, N, and NE) shift for the centroid of the breeding range for most wetland species (figure 2) have been documented in multiple studies in North America and Europe possibly due to the general south-north latitudinal temperature gradient (Hickling et al 2006, Gillings et al 2015, Huang et al 2017, Williams and Blois 2018). The NW shift of many wetland bird species could reflect a corresponding changed patterns of precipitation (Gillings et al 2015). A previous study observed that changes in precipitation patterns resulted in many species undergoing westward shifts (van der Wal et al 2013).

Our models probably overestimate the short-term impacts of environmental change because some of the inherent uncertainties associated with SDMs. A primary source of uncertainty in our study is the unaccounted factors such biotic interactions microclimatic conditions and species adaptability (Polaina *et al* 2021). A further source of uncertainty is the nature of EBBA2 data, which represent the transient distributions for many species including occurrences collected from old steady-state and newly colonized sites.

Our study calls for urgent intervention to preserve, manage, and restore the wetlands across Europe, which requires applying conservation measures at continental and national scales. We recommend to continue applying effective conservation measures such as wetland restoration and creation (Kačergytė et al 2021). Where the economic cost for restoring the natural wetlands is high, wetland creation is a potential alternative (Sebastián-González and Green 2016, Lehikoinen et al 2017). Additionally, previous studies showed that under effective governance including controlling bird hunting and restoring their potential habitats, wetlands can be refugia for wetland birds (Amano et al 2018, Kirby et al 2008). We recommend also applying spatial conservation planning, as it may inform the conservationists and decision-makers where to prioritize the conservation efforts.

Data availability statement

The data that support the findings of this study are openly available at the following URL/DOI: https://doi.org/10.15468/adtfvf.

Acknowledgments

We are very grateful to EBCC and all its contributors and GBIF for providing, curating, and making publicly available occurrence data from the EBBA1. We also acknowledge people and institutions that make public all the environmental data that we used in this research. Thanks to EBBA2 contributors for providing us with their recently published data. We also acknowledge the Scientific Project of the State Order

of the Government of Russian Federation to Lomonosov Moscow State University No. 121032300105-0 for participating in EBBA2 data. Our research was funded through the 2017–2018 Belmont Forum and BiodivERsA joint call for research proposals, under the BiodivScen ERA—Net COFUND program, with the following funding organizations: the Academy of Finland (Univ. Turku: 326327, Univ. Helsinki: 326338), the Swedish Research Council (Swedish Univ. Agric. Sci: 2018–02440, Lund Univ.: 2018–02441), the Research Council of Norway (Norwegian Instit. for Nature Res., 295767), and the National Science Foundation (Cornell Univ., ICER-1927646), and we also acknowledge the Swedish Environmental Protection Agency.

ORCID iDs

Alaaeldin Soultan https://orcid.org/0000-0002-3976-2657

Diego Pavón-Jordán https://orcid.org/0000-0001-5105-3426

Ute Bradter https://orcid.org/0000-0001-5687-

Brett K Sandercock https://orcid.org/0000-0002-9240-0268

Elie Gaget https://orcid.org/0000-0003-3462-9686

Peter Knaus https://orcid.org/0000-0001-8165-

Ingar Jostein Øien https://orcid.org/0000-0003-0986-2726

Dimitrije Radišić https://orcid.org/0000-0003-2716-9829

Draženko Z Rajković https://orcid.org/0000-0002-2626-0076

Tomas Pärt https://orcid.org/0000-0001-7388-6672

References

- Allouche O, Tsoar A and Kadmon R 2006 Assessing the accuracy of species distribution models: prevalence, kappa and the true skill statistic (TSS) *J. Appl. Ecol.* 43 1223–32
- Amano T, Székely T, Sandel B, Nagy S, Mundkur T, Langendoen T, Blanco D, Soykan C U and Sutherland W J 2018 Successful conservation of global waterbird populations depends on effective governance Nature 553 199–202
- Andriamasimanana R H and Cameron A 2013 Predicting the impacts of climate change on the distribution of threatened forest-restricted birds in Madagascar *Ecol. Evol.* 3 763–9
- Araújo M B, Thuiller W and Yoccoz N G 2009 Reopening the climate envelope reveals macroscale associations with climate in European birds *Proc. Natl Acad. Sci. USA* 106 F45–6
- Areias Guerreiro J, Mira A and Barbosa A M 2016 How well can models predict changes in species distributions? A 13-year-old otter model revisited *Hystrix* 27
- Barbet-Massin M, Rome Q, Villemant C and Courchamp F 2018 Can species distribution models really predict the expansion of invasive species? *PLoS One* 13 e0193085
- Barbet-Massin M, Thuiller W and Jiguet F 2012 The fate of European breeding birds under climate, land-use

- and dispersal scenarios *Glob. Change Biol.* **18** 881–90
- BirdLife International 2021 European Red List of Birds (Luxembourg: Office for Official Publications of the European Communities) (available at: http://datazone.birdlife.org/info/euroredlist2021)
- Brommer J E 2004 The range margins of northern birds shift polewards *Ann. Zool. Fenn.* **41** 391–7
- Brommer J E, Lehikoinen A and Valkama J 2012 The breeding ranges of Central European and Arctic bird species move poleward *PLoS One* 7 e43648
- Brun P, Kiørboe T, Licandro P and Payne M R 2016 The predictive skill of species distribution models for plankton in a changing climate *Glob. Change Biol.* 22 3170–81
- Bui R, Buliung R N and Remmel T K 2012 Aspace: a collection of functions for estimating centrographic statistics and computational geometries for spatial point patterns
- Carroll C, Lawler J J, Roberts D R and Hamann A 2015 Biotic and climatic velocity identify contrasting areas of vulnerability to climate change $PLoS\ One\ 10\ e0140486$
- Cashion T, Nguyen T, ten Brink T, Mook A, Palacios-Abrantes J and Roberts S M 2020 Shifting seas, shifting boundaries: dynamic marine protected area designs for a changing climate *PLoS One* **15** e0241771
- Cianfrani C, Broennimann O, Loy A and Guisan A 2018 More than range exposure: global otter vulnerability to climate change *Biol. Conserv.* 221 103–13
- Devictor V et al 2012 Differences in the climatic debts of birds and butterflies at a continental scale Nat. Clim. Change 2 121-4
- Devictor V, Julliard R, Couvet D and Jiguet F 2008 Birds are tracking climate warming, but not fast enough *Proc. R. Soc.* B 275 2743–8
- Fielding A H and Bell J F 1997 A review of methods for the assessment of prediction errors in conservation presence/absence models *Environ. Conserv.* 24 38–49
- Frederiksen M, Korner-Nievergelt F, Marion L and Bregnballe T 2018 Where do wintering cormorants come from?

 Long-term changes in the geographical origin of a migratory bird on a continental scale *J. Appl. Ecol.* 55 2019–32
- Furfey P H 1927 A note on Lefever's 'standard deviational ellipse' Am. I. Sociol. 33 94–98
- Gaget E *et al* 2021 Protected area characteristics that help waterbirds respond to climate warming *Conserv. Biol.* (https://doi.org/10.1111/cobi.13877)
- Gillings S, Balmer D E and Fuller R J 2015 Directionality of recent bird distribution shifts and climate change in Great Britain Glob. Change Biol. 21 2155–68
- Goberville E, Beaugrand G, Hautekèete N C, Piquot Y and Luczak C 2015 Uncertainties in the projection of species distributions related to general circulation models *Ecol. Evol.* 5 1100–16
- Green A J and Elmberg J 2014 Ecosystem services provided by waterbirds Biol. Rev. 89 105–22
- Gregory R D, Willis S G, Jiguet F, Voříšek P, Klvaňová A, van Strien A, Huntley B, Collingham Y C, Couvet D and Green R E 2009 An indicator of the impact of climatic change on European bird populations *PLoS One* 4 e4678
- Hagemeijer J and Blair M 1997 The EBCC Atlas of European Breeding Birds: Their Distribution and Abundance (London: T & A D Poyser) cxli, 903
- Hamilton D J, Ankney C D and Bailey R C 1994 Predation of zebra mussels by diving ducks: an exclosure study *Ecology* 75 521–31
- Harrison P A, Vanhinsbergh D P, Fuller R J and Berry P M 2003 Modelling climate change impacts on the distribution of breeding birds in Britain and Ireland J. Nat. Conserv. 11 31–42
- Hickling R, Roy D B, Hill J K, Fox R and Thomas C D 2006 The distributions of a wide range of taxonomic groups are expanding polewards *Glob. Change Biol.* 12 450–5
- Hijmans R J 2019 Geosphere: spherical trigonometry (https://cran.r-project.org/package=geosphere)

- Hitch A T and Leberg P L 2007 Breeding distributions of North American bird species moving north as a result of climate change *Conserv. Biol.* **21** 534–9
- Hovick T J, Allred B W, McGranahan D A, Palmer M W, Dwayne Elmore R and Fuhlendorf S D 2016 Informing conservation by identifying range shift patterns across breeding habitats and migration strategies *Biodivers. Conserv.* 25 345–56
- Huang Q, Sauer J R and Dubayah R O 2017 Multidirectional abundance shifts among North American birds and the relative influence of multifaceted climate factors Glob. Change Biol. 23 3610–22
- Huntley B, Collingham Y C, Willis S G and Green R E 2008 Potential impacts of climatic change on European breeding birds *PLoS One* **3** e1439
- Huntley B, Green R E, Collingham Y and Willis S G 2007 A

 Climatic Atlas of European Breeding Birds (Barcelona: Lynx
 Edicions) 521
- Hurtt G et al 2019 Harmonization of global land use change and management for the period 2015–2300
- Hurtt G et al 2020 Harmonization of global land-use change and management for the period 850–2100 (LUH2) for CMIP6 Geosci. Model Dev. Discuss. 13 5425–64
- IPCC 2014 Climate Change 2014: Synthesis Report. Contribution of Working Groups I, II and III to the Fifth Assessment Report of the Intergovernmental Panel on Climate Change ed , R K Pachauri and L A Meyer (Geneva: IPCC 151) (available at: www.ipcc.ch/pdf/assessment-report/ar5/syr/SYR_AR5_ FINAL_full_wcover.pdf)
- Jetz W, Wilcove D S and Dobson A P 2007 Projected impacts of climate and land-use change on the global diversity of birds PLoS Biol. 5 e157
- Johnson D P and Wilson J S 2009 The socio-spatial dynamics of extreme urban heat events: the case of heat-related deaths in Philadelphia Appl. Geogr. 29 419–34
- Kačergyte I, Arlt D, Å B, Żmihorski M, Knape J, Rosin Z M and Pärt T 2021 Evaluating created wetlands for bird diversity and reproductive success Biol. Conserv. 257 109084
- Karger D N, Conrad O, Böhner J, Kawohl T, Kreft H, Soria-Auza R W, Zimmermann N E, Linder H P and Kessler M 2017 Climatologies at high resolution for the earth's land surface areas *Sci. Data* 4 1–20
- Karger D N and Zimmermann N E 2018 CHELSAcruts—high resolution temperature and precipitation timeseries for the 20th century and beyond *EnviDat* (https://doi.org/ 10.16904/envidat.159)
- Keller V et al 2020 European Breeding Bird Atlas 2: Distribution, Abundance and Change (Barcelona: European Bird Census Council and Lynx Edicions)
- Kirby J S, Stattersfield A J, Butchart S H M, Evans M I, Grimmett R F A, Jones V R, O'sullivan J, Tucker G M and Newton I 2008 Key conservation issues for migratory landand waterbird species on the world's major flyways *Bird Conserv. Int.* 18 S49–73
- Koschová M, Kuda F, Hořák D and Reif J 2014 Species' ecological traits correlate with predicted climatically-induced shifts of European breeding ranges in birds *Community Ecol.* 15 139–46
- Kujala H, Vepsäläinen V, Zuckerberg B and Brommer J E 2013 Range margin shifts of birds revisited—the role of spatiotemporally varying survey effort Glob. Change Biol. 19 420–30
- Langham G M, Schuetz J G, Distler T, Soykan C U and Wilsey C 2015 Conservation status of North American birds in the face of future climate change *PLoS One* 10 e0135350
- Lee T M and Jetz W 2011 Unravelling the structure of species extinction risk for predictive conservation science *Proc. R. Soc.* B 278 1329–38
- Lehikoinen P, Lehikoinen A, Mikkola-Roos M and Jaatinen K 2017 Counteracting wetland overgrowth increases breeding and staging bird abundances *Sci. Rep.* 7 1–11
- Lehner B and Döll P 2004 Development and validation of a global database of lakes, reservoirs and wetlands *J. Hydrol.* 296 1–22

- Littlefield C E, McRae B H, Michalak J L, Lawler J J and Carroll C 2017 Connecting today's climates to future climate analogs to facilitate movement of species under climate change Conserv. Biol. 31 1397–408
- Liu C, White M and Newell G 2013 Selecting thresholds for the prediction of species occurrence with presence-only data J. Biogeogr. 40 778–89
- Mesgaran M B, Cousens R D and Webber B L 2014 Here be dragons: a tool for quantifying novelty due to covariate range and correlation change when projecting species distribution models *Divers. Distrib.* 20 1147–59
- Montalvo T and Figuerola J 2006 The distribution and conservation of the Kentish Plover *Charadrius alexandrinus* in Catalonia *Rev. Catalana d'Ornitologia* **22** 1–8 (https://dialnet.unirioja.es/servlet/articulo?codigo=4670388)
- Montràs-Janer T, Knape J, Stoessel M, Nilsson L, Tombre I, Pärt T and Månsson J 2020 Spatio-temporal patterns of crop damage caused by geese, swans and cranes—implications for crop damage prevention *Agric. Ecosyst. Environ.* **300** 107001
- Musilová Z, Musil P, Zouhar J, Adam M and Bejček V 2018 Importance of Natura 2000 sites for wintering waterbirds: low preference, species' distribution changes and carrying capacity of Natura 2000 could fail to protect the species *Biol. Conserv.* 228 79–88
- Musilová Z, Musil P, Zouhar J and Romportl D 2015 Long-term trends, total numbers and species richness of increasing waterbird populations at sites on the edge of their winter range: cold-weather refuge sites are more important than protected sites *J. Ornithol.* **156** 923–32
- Newbold T 2018 Future effects of climate and land-use change on terrestrial vertebrate community diversity under different scenarios *Proc. R. Soc.* B **285** 20180792
- Ordonez A and Williams J W 2013 Climatic and biotic velocities for woody taxa distributions over the last 16 000 years in eastern North America *Ecol. Lett.* **16** 773–81
- Østnes J E and Kroglund R T 2015 The establishment of a breeding population of Smew Mergellus albellus in an atypical habitat on the Atlantic coast of Norway *Ornis Svec.* 25 59–64
- Parmesan C *et al* 1999 Poleward shifts in geographical ranges of butterfly species associated with regional warming *Nature* **399** 579–83
- Pavón-Jordán D *et al* 2019 Habitat- and species-mediated shortand long-term distributional changes in waterbird abundance linked to variation in European winter weather *Divers. Distrib.* **25** 225–39
- Pavón-Jordán D *et al* 2020 Positive impacts of important bird and biodiversity areas on wintering waterbirds under changing temperatures throughout Europe and North Africa *Biol. Conserv.* 246 108549
- Pievani T 2014 The sixth mass extinction: Anthropocene and the human impact on biodiversity *Rend. Lincei* 25 85–93
- Polaina E, Soultan A, Pärt T and Rodriguez Recio M 2021 The future of invasive terrestrial vertebrates in Europe under climate and land-use change *Environ. Res. Lett.* 16 044004
- R Core Team 2016 R: a language and environment for statistical computing *Vienna, Austria R Found. Stat. Comput.* (available at: www.R-project.org/)
- Rayfield B, James P M A, Fall A and Fortin M J 2008 Comparing static versus dynamic protected areas in the Québec boreal forest Biol. Conserv. 141 438–49
- Reif J and Flousek J 2012 The role of species' ecological traits in climatically driven altitudinal range shifts of central European birds *Oikos* 121 1053–60
- Russell D, Wanless S, Collingham Y, Huntley B and Hamer K 2015 Predicting future European breeding distributions of British seabird species under climate change and unlimited/no dispersal scenarios *Diversity* 7 342–59
- Sales L, Ribeiro B R, Chapman C A and Loyola R 2020 Multiple dimensions of climate change on the distribution of Amazon primates Perspect. Ecol. Conserv. 18 83–90

- Sebastián-González E and Green A J 2016 Reduction of avian diversity in created versus natural and restored wetlands *Ecography* 39 1176–84
- Skov F and Svenning J C 2004 Potential impact of climatic change on the distribution of forest herbs in Europe *Ecography* 27 366–80
- Sohl T L 2014 The relative impacts of climate and land-use change on conterminous united states bird species from 2001 to 2075 PLoS One 9 e112251
- Soultan A, Wikelski M and Safi K 2019 Risk of biodiversity collapse under climate change in the Afro-Arabian region *Sci. Rep.* **9** 955
- Stockwell D R and Peterson A T 2002 Effects of sample size on accuracy of species distribution models *Ecol. Modelling* 148 1–13
- Taheri S, Naimi B and Araújo M B 2016 Did British breeding birds move north in the late 20th century? Clim. Change 3 1–5
- Tayleur C, Caplat P, Massimino D, Johnston A, Jonzén N, Smith H G and Å L 2015 Swedish birds are tracking temperature but not rainfall: evidence from a decade of abundance changes *Glob. Ecol. Biogeogr.* 24 859–72
- Teo S S 2001 Evaluation of different duck varieties for the control of the golden apple snail (*Pomacea canaliculata*) in transplanted and direct seeded rice *Crop Prot*. 20 599–604
- Thomas C D and Lennon J J 1999 Birds extend their ranges northwards *Nature* 399 213
- Thuiller W, Georges D and Engler R 2016 Biomod2: ensemble platform for species distribution modeling *R Packag. version*

- 3.3–13/r726 (available at: https://r-forge.r-project.org/projects/biomod/)
- Tittensor D P *et al* 2014 A mid-term analysis of progress toward international biodiversity targets *Science* 346 241–4
- van der Wal J, Murphy H T, Kutt A S, Perkins G C, Bateman B L, Perry J J and Reside A E 2013 Focus on poleward shifts in species' distribution underestimates the fingerprint of climate change *Nat. Clim. Change* 3 239–43
- Virkkala R, Heikkinen R K, Leikola N and Luoto M 2008 Projected large-scale range reductions of northern-boreal land bird species due to climate change *Biol. Conserv.* 141 1343–53
- Virkkala R and Lehikoinen A 2014 Patterns of climate-induced density shifts of species: poleward shifts faster in northern boreal birds than in southern birds *Glob. Change Biol.* **20** 2995–3003
- Wang X, Kuang F, Tan K and Ma Z 2018 Population trends, threats, and conservation recommendations for waterbirds in China *Avian Res.* **9** 14
- Williams J E and Blois J L 2018 Range shifts in response to past and future climate change: can climate velocities and species' dispersal capabilities explain variation in mammalian range shifts? *J. Biogeogr.* 45 2175–89
- Williamson L, Hudson M, O'Connell M, Davidson N, Young R, Amano T and Székely T 2013 Areas of high diversity for the world's inland-breeding waterbirds *Biodivers. Conserv.* 22 1501–12
- Zuckerberg B, Woods A M and Porter W F 2009 Poleward shifts in breeding bird distributions in New York State *Glob. Change Biol.* 15 1866–83